# ROVER VENTURER MAGAZINE





It starts with Scouts.

Editor –J Kirby McCuaig Graphics –James Kam Associate Editor – Helen Ho Columnist - Tessa - Shelvey

# ROVER VENTURE MAGAZINE

# Letters to the Editor: send them in by e-mail or by pen, pencil or crayon

## **Recent E-mail**

Thanks Chris and hi John!

I thoroughly enjoyed the magazine. I have shared it with all my Venturers and families. Thanks so much for your hard work. I would love to be on the mailing list and appreciate any suggestions you might have.

YIS Janine 68th Toronto Venturer Company


On behave of the staff at Ro Vent Mag, thank you for the encouraging words.

John Kirby McCuaig Editor – Ro Vent Mag

Congratulations to one of our own at the magazine, Helen Ho received her Queen's Venturer Award on October 27th at Queens Park (Ontario's Provincial Legislature).

J Kirby McCuaig

Editor-Ro Vent Mag



# **Don't Get Caught in the Dark**

Have you ever been out hiking and suddenly found yourself caught out in the dark? Well it happened to me and my hiking partner. We were hiking on the Owl Lookout Trail in the Adirondacks. We had hiked Baxter Mountain in the morning and after doing some sightseeing in the area started out on the Owl Lookout Trail after 3 pm. This was a trail neither of us knew anything about except that it was supposed to be short at only a mile in length. We foolishly didn't bring a map with us as it was a T&B trail (there and back) so we didn't think we needed one. This trail was all up hill. It was a gradual and we took our time taking in the scenery. After about 1½ hours there was no sign of the look out ahead. I started wondering how much further. My hiking partner and I were starting to get tired as we had done another fairly challenging hike up Baxter Mountain in the morning. It was starting to get dark. I was tempted to keep going to the lookout but my hiking partner suggested in 10 minutes we turn around as it was not safe to keep going, especially as we were in the mountains. The trail wasn't well marked and was quite rocky. If one of us fell and became injured we might have had to spend the night in the woods. A scary thought! Luckily my partner had a flash light in case we needed it. We turned around and quickly hiked back to our car. 15 minutes later it was pitch black.



A couple of months later my hiking partner and I were hiking on the Bruce trail in the Niagara section. This was our third hike towards completing an end to end of the Bruce trail. It was November, a time of the year when it gets dark quite early. It had been a busy week for the both of us so we were a bit late getting out on the trail. I had made an ambitious goal of doing 13 km's that day which in hindsight was too ambitious considering the time we got started. When you hike on a linear trail you need to park at the end of the hike and get a lift to the start. We drove to Brock University and got a taxi to Woodend Conservation Area where we left off our end to end hike last time. By then it was 12:30. We enjoyed ourselves on the hike. My hiking partner stopped frequently to take photos of the Welland canal and other interesting historical features along the way. Before we knew it was starting to get dark. Oh no!! Luckily we were hiking through the St. Catherines area and passed by a Canadian Tire. After warming up inside my partner decided to purchase a flashlight. We were about to need it. The end of our hike took us through a woodlot. As we were entering the woods it became dark. Unfortunately there was no full moon that night. Luckily we had the flashlight. It was an LED. I couldn't believe how well it lit up the way. We

accidently missed a turn blaze and left the trail for about 500 metres. When we realized our mistake we turned back and luckily found where we had gone wrong. Finally we got to our car at Brock University where we enjoyed a much deserved rest.



Lesson learned. Ensure your pack has the essentials when hiking in the winter months. A flashlight, whistle, map & compass, first aid kit, Swiss army knife, and matches or flint and steel, all good things to have with you.

See you on the trail!

Tessa Shelvey 6<sup>th</sup> Willowdale Rovers

Editor and Hiking Partner Notes: 1) Yes we agreed to turn around after 10 more minutes as we calculated how long we had been hiking and when nightfall was expected. 2) Tessa while being an extremely experienced hike leader, normally she is involved in hikes of less than 4 hours that usually begin at 10:00 am per Bruce Trail standard and 3) BTC hikes are pre-hiked by the Hiker Leaders to ensure they know what to expect when later leading their hike.

Finally the Six Essentials from my Humber College Outdoor Program: Whistle (Signalling), Compass (Navigation), Flint (Fire Starting), Metal Cup (Water Purification), Knife (Tool) and Flashlight (Illumination).

What are the Essentials you carry?

John Kirby McCuaig Editor – Ro Vent Mag

# Photo Journal – Genesis Moot 2018






Photos by Eric Boymans, 6<sup>th</sup> Willowdale Rovers

# The Welland Canal

By: Tessa Shelvey, 6<sup>th</sup> Willowdale Rovers

Looking for somewhere to ride your bike this spring? How about along the Welland Ship Canal down in The City of Thorold? It's fairly flat for riding and if you are into history there is a lot to learn in this southerly part of Ontario. The Welland Canal is part of the St. Lawrence Seaway. The seaway connects the Great Lakes all the way to the Atlantic Ocean. You may be aware of the existing Welland Canal built in 1932 which operates 24 hours a day, seven days a week from March until Christmas but did you know this is actually the fourth Welland canal. There have been three previous canals used to ferry ships from Lake Erie into Lake Ontario.

The first canal was built in 1824 and opened in 1829. This canal was 44km's long, had 40 locks and was made entirely of wood. You won't find much evidence of the first canal left as it has pretty much disintegrated or been buried. In 1841 work began to deepen the 1<sup>st</sup> canal and reduce the number of locks to 27. In 1848 the deep path was extended to the Atlantic Ocean via the St. Lawrence Seaway. In 1859 the Welland railway opened which ran parallel to the canal with the same start and end points. The trains that ran alongside the canal were used to carry cargo which was too big to be taken through the canal. In 1887 the canal was deepened again to 4.3 metres with 26 stone locks. This third canal had a tunnel built beneath it called the Merritton tunnel.



By 1913 it was realized that the  $3^{rd}$  Welland Canal was too small to accommodate the increasingly larger ships that needed to pass from Lake Erie to Lake Ontario. The  $4^{th}$  Welland

canal was completed in August 1932. It is 43.13km's in length. The average time for a ship to pass through the canal is 8-12 hours. In bad weather it can take as long as 15 hours. This canal has 8 locks. Lock 8 in Port Colbourne is the longest lock in the world at 420.6 metres. It takes about 33minutes for a ship to enter a lock, be raised up or down and then leave the lock. The cost to take a ship through the canal can vary from \$19,000 to \$38,000 for a single trip. Pleasure boats pay \$80.00 to go through the canal. Sailboats are allowed through the canal but only under power because it is difficult for a person to steer a sailing boat straight in such a small space. They also don't have any brakes. Many ships carry a flag on the sternpost of the ship or on the mall mast. The flag will always be of the country which the ship is registered.



You can get to the Welland Canal by the following highways.

- QEW to St. Catharines
- HWY 58 to Thorold, Welland and Port Colborne
- HWY 20 to Thorold
- HWY 3 to Port Colborne
- HWY 406 to St. Catharines, Thorold and Welland

## References:

https://en.wikipedia.org/wiki/Welland Canal#Second Welland Canal

http://www.thorold.com/content/frequently-asked-questions-about-welland-canal

# Out & About

## Number 52

# The Long Trail – Vermont



In North America there are now many long distance trails. In Canada the Trans Canada Trail, the Bruce Trail, West and East Coast Trails. In the U.S. The Appalachian Trail, the Pacific Coast Trail and the John Muir Trail. The Long Trail is considered the oldest long distance trail in the U.S. and is also considered the inspiration for the Appalachian Trail (a continuous trial from the state of Georgia to the state of Maine)

Construction began in 1910 on the Long Trail and was completed in 1930 by the Green Mountain Club. Whereas the Bruce Trail isn't designed to provide overnight camping, the Long Trail has over 60 cabins, shelters and tent sites along the 272 miles of path for backpackers.

Tessa and I travelled to Vermont from New York, crossing Lake Champlain by ferry to hike part of divisions 5 and 6 of the trail east of Rutland, Vermont. The Appalachian Trail shares the path with the Long Trail from the Massachusetts border until division 6, where it heads east to New Hampshire. We wanted to hike the trail to the area in which the trails diverge and the Long Trail heads north to the Canadian Border. We couldn't resist the opportunity to hike part of these historic trails after hiking in the Adirondacks of New York.

On our hike in September we met one couple who had been hiking the Appalachian Trail from the southern terminus in Georgia since April. This really took us back when we considered our modest goal of hiking the Bruce Trail over several years.

Trails like the Long Trail have volunteer groups/organizations ensuring their continual existence and maintenance. The trails are an opportunity to add outdoor activity to your group's program, a source for service hours and an opportunity to show your commitment to our environment. In southern Ontario Scout Groups have planted milkweed plants for Monarch Butterflies and built nesting boxes for Bluebirds for the Bruce Trail Conservancy.



Update on our progress of our end to end hiking of the Bruce Trail? We are still in the Niagara section. Our thanks to the organizers of the Alders Challenge for allowing us to sweep on this year's hike which began at Brock University. Especially for the ride back to our car on Saturday. Our current goal is to complete the Niagara Section by the spring of 2019.

By the way what goals have you set for yourself? Let us know. Send us your story. See you out on the trail!

"Keep the Shiny Side of the Canoe Down"

# **Ontario Events**

#### 67's Scout Night

TD Place Ottawa, Ontario February 2, 2019 Fevo.me/scout67

# 1<sup>st</sup> Aylmer Fireside Gala 100<sup>th</sup> Anniversary of Scouting

Centre Aydelu Aylmer, Ontario February 2, 2019

#### **Snow Moot – Mardi Gras**

Mount Nemo Scout Reserve February 15-17, 2019 www.1sthamiltonrovers.ca

#### **Outdoor Adventure Show**

The International Centre Toronto, Ontario February 22-24, 2019

## 2019 Eastern Ontario Memorabilia and Badge Trading

Scout Canada Headquarters
Ottawa, Ontario
March 8-9, 2019
Ottawa.area.badgers@gmail.com

## Llama Moot 2019 Escape from Alpaca-traz

Barber Scout Camp Guelph, Ontario March 22-24, 2019 Ilamamoot@hotmail.com

#### **Brant Venturer Assembly**

Camp Impessa Paris, Ontario April 5-7, 2019 www.veturerassembly.com

#### **Auto Moot**

Cobourg Scout Reserve Cobourg, Ontario April 26-28, 2019 automoot@outlook.com

#### **RSVP Camp 2019**

Camp Opemikon Maberly, Ontario May 3-5, 2019 Rsvp.narc@gmail.com

#### **Vertical Skills Camp 2019**

Camp Opemikon Maberly, Ontario May 31 – June 2, 2019 scouteralex@gmail.com

#### **Vent Company-Toronto Scavenger Race**

Toronto, Ontario May 4, 2019 Companyrace.weebly.com

#### JOTT

May 11, 2019 Hike Anywhere You Want! jotthikechief@gmail.com

# 100<sup>th</sup> Anniversary Rover Moot

Camp Opemikon
Perth, Ontario
May 17-20, 2019
<a href="mailto:tricouncilmoot@gmail.com">tricouncilmoot@gmail.com</a>

## **Redneck County Venturee**

Everton Scout Camo Rockwood, Ontario May 31 – June 2, 2019

Facebook: Redneck County Venturee





# 67's SCOUTS NIGHT

# SAT FEB 2 ACTIVITES START AT 6 PM PUCK DROP 7 PM

includes a one-of-a-kind 67's Scouts Badge!

Join Scouts Canada and the Ottawa 67's at The Arena at TD Place for the annual Scouts Night! It will be an evening filled with fun for you and your fellow scouting community. Pre-game activities include a 67's concourse challenge and kids zone!

MORE INFORMATION AND TICKETS AVAILABLE AT FEVO.ME/SCOUT67

#NOQUIT



SATURDAY, FEBRUARY 9, 2019 - 7:30PM

TRIBUTE COMMUNITIES CENTRE

# WHITE PINE SCOUTING SAVES



WHITE PINE SPECIAL PRICING

\$80.00 \$60.00 **P3** 

\$8.00 order surcharge will be applied to all group orders.

GET YOUR TICKETS TODAY - CONTACT JENNIFER! 905-621-7093 OR 1STGROUPCOMMISSIONER@GMAIL.COM





Prices include all facility fees and taxes. Offer valid until 8-Feb-19 or while quantities last



# **Snow Moot 2019**

February 15 -17, 2019

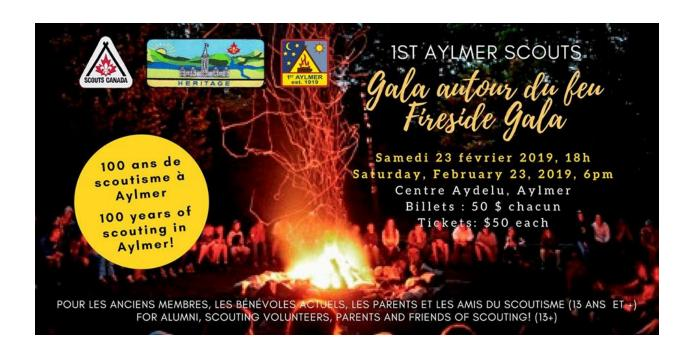
Camp Nemo

snowmoot@hotmail.com

# The Parade Starts Here.

Come be a Reveller with Snowball and his friends as they head to Mardi Gras. Take an adventure down to the Bayou of Camp Nemo and embody the colours; Purple with Justice, Green with Faith, and Gold with the Voice of Power.

**CAMP NEMO FUNDRAISER** This year instead of the annual food drive we will be hosting a fundraiser. All weekend long you are welcome to come to Confederation Lodge make a donation and receive some nice hot coffee, tea or hot chocolate.







# 2019 EASTERN ONTARIO "MARCH BREAK" SCOUTING MEMORABILIA & BADGE TRADING EVENT

# FRIDAY, MARCH 8th (6 PM - 9 PM) SATURDAY, MARCH 9th (9 AM - 2 PM)

SCOUTS CANADA HEADQUARTERS 1345 Baseline Rd., Ottawa, ON

AUCTION - IN SUPPORT OF THE NATIONAL SCOUT MUSEUM & NO ONE LEFT BEHIND

**DISPLAYS / TRADING / DEALERS** 

GREAT EVENT FOR FAMILIES AND SCOUTS OF ALL AGES
REFRESHMENTS AVAILABLE FOR PURCHASE
ADMISSION IS FREE!!!

VISIT THE NATIONAL SCOUT MUSEUM
Lodging:

Best Western Plus Ottawa Kanata, Bells Corners - 613-828-2741
Holiday Inn Express & Suites Ottawa West-Nepean, Bells Corners - 613-690-0100
Days Inn by Wyndham Ottawa West, Bells Corners - 613-726-1717

******	**************************************	*****
	NAME:	
ADDRESS: _		
	PHONE:	
	EMAIL:	
	TABLE(S) at \$15 each = \$, additional tables by donation if	available

Send Reservation to:
Marc Couturier 2-855 Grenon Ave, Ottawa, ON
Email: ottawa.area.badgers@gmail.com

# **VENTURER ASSEMBLY**

# **PRESENTS**




Location: Camp Impeesa

Date: April 5<sup>th</sup> - 7<sup>th</sup> 2019

http://www.venturerassembly.com

Cheques payable to: Scouts Canada Haldimand Rovers, 48 West River Street Paris, ON, N3L 2V1



# **Nepean Area Rover Crew**

presents

# RSVP CAMP 2019

# Bring your own theme!

When: May 3 - 5, 2019

Where: Camp Opemikon, 530 Hanna Rd., Maberly, ON

Who: Rangers, Scouts, Venturers & Pathfinders

**How Much:** \$35 for Youth, \$15 for Scouters / Guiders \$5 off for Early Registration (closes 5 PM EST January 18, 2019)

# What can we do?

**Archery** 

High & low ropes
Tug 'o War
Canoeing
Badge Trading

Badge Trading Tomahawk Rope Bridge

Slackline



Field Games
such as
Giant Jenga,
Kubb tournament
& Lawn Darts



# Saturday night activities include a Campfire, Dance & Chocolate Fondue.

We provide the melted chocolate, you provide the fruit.

For more information, or to requests a registration package, please email: RSVP.NARC@gmail.com

# **Vent Company - Toronto Scavenger Race**

6 HOURS - 200+ POSSIBLE CHALLENGES
MAY 4 – 2019 (MAY 25 RAIN DATE)
COURTESY OF... THE OSHAWA ADVENTURE GROUP





- -Phone App Based (about 400Mb data used per team)
- -Scoring & Leaderboard REAL TIME
- -Videos & Photos on the fly
- -Text & GPS challenges. REAL TIME
- -Teams of 3 to 6
- -\$25 per team entry fee + transit passes
- -Plan your strategy
- -Stay together as a team
- -Compete against other teams in an all out race that is won using strategy and the willingness to take on the craziest of challenges.

All challenges take place in major Toronto Landmarks
Kensington Market, St. Lawrence Market, Toronto Island, The Necropolis and
more....

# BONUS POINTS AWARDED LIVE FOR TRULY EPIC VIDEO AND PHOTO SUBMISSIONS

# **CURIOUS...**

companyrace.weebly.com

or text Steve Lines Oshawa AdVenture Group 905-706-1183

#### **Canada Wide**

## JOTT-Jamboree On The Trail May 11, 2019 Hike Anywhere you want!

jotthikechief@gmail.com

#### **Eastern Canada**

#### **Outdoor Adventure Show**

Palais des Congress Montreal, Quebec March 16-17, 2019

# Atlantic Jamboree 2020 Volunteers Needed!

Camp Nedooae Elderbank, Nova Scotia Aj2020@scuts.ca

#### Western Canada

## Rovent 2019

E C Manning Provincial Park, Alberta February 15-28, 2019 www.Rovent.ca

## **Venturers Artic Challenge**

Camp Alloway, Manitoba February 16-18, 2019

## **Outdoor Adventure Show**

BMO Centre Calgary, Alberta February 22-24, 2019

# Nite Hike 2019

Pacific Spirit Park Vancouver, British Columbia April 13-14, 2019 TBD www.nitethike.org

## **All Sections Rally**

Assiniboia Downs Winnipeg, Manitoba April 27, 2019

## Pacific Jamboree – Myths & Legends Offers of Service

Camp Barnard Sooke, British Columbia July 6 -19, 2019 oosregistrar@scouts.ca

# Jamboree on the Trail (JOTT)



# Join the World Wide Scouting Hike On Saturday, May 11<sup>th</sup> 2019

Cost of badge is \$2.00

\*Jamboree on the Trail is a world hiking event held every year for ALL scouting sections at http://jamboreeonthetrail.org

\* \* \* \*

For more information contact:

Dave Wiebe: jotthikechief@gmail.com
Twitter - @jotthike #jott2019
Instagram - @jotthike
Facebook – Jamboree on the Trail

# **JOTT - Night Hike**



Cost of badges is \$5.00 and this is geared toward Venturer Scouts, Rover Scouts and Senior Scouts

We suggest that you do a night hike on Friday night May 10<sup>th</sup>
Contact jotthikechief@gmail.com

For more details

# **International Events**

#### 24th World Scout Jamboree

Hosted by US, Mexico & Canada Summit Bechtel Family Nat'l Scout Reserve Beckley, West Virginia, U.S.A. August 2019

www.2019wsj.org

13<sup>th</sup> Asia-Pacific Region Moot & 21<sup>st</sup> Australian Rover Moot

Camp Cottermouth
Canberra, ACT, Australia
December 30, 2019 – January 10, 2020
Facebook: CBR Moot

# 16<sup>th</sup> World Scout Moot

Larch Hill, Ireland
July 22 – August 1, 2021
Worldscoutmoot2021@scouts.ie

ecko Rutka 領巾 Bidel Speiderskerf Marama Mande Марама Хустина groepsdas Khan\_quàng Foulard Alampay Syal Cserkésznyakkendő 항건 Μαντήλι Pfadfind فشكال الودنول Neckerchief (acu Karalensuwa Hasdu Rutka 領巾 Bündel Speide sk ල්න්සුව serkésznyakkendő ıdfinderhalstuch Necko Rutka 領巾 ScoutScarfDayouthalsduk الم

# 30 Dec - 10 Jan

Canberra, ACT



Looking for another summer adventure? Enjoy the next major Australian Rover event - CBR Moot in 2020!

Join the 21st Australian Rover Moot in the Nation's capital as CBR Moot takes you on a journey to expand your horizons, challenge yourself, and encourages you to experience new and fun activities.

Your adventure begins on Monday 30th December 2019 with the opening ceremony. Embark on expeditions from 1st – 5th January 2020, and enjoy onsite and offsite activities until closing ceremony on the 10th January 2020. Participants will depart on Saturday 11th January 2020.

Facebook: CBR Moot